

# **Station Features**

### **Accessible for everyone**

- Up and down escalators at each station
- Elevators, with an extra elevator at Broadway-City Hall Station for more capacity at the Canada Line connection
- Clear and audible public address system
- Tactile tiles to support passengers with visual impairments
- Hands-free gate access for eligible customers and accessible ticket vending machines

### **Aesthetics**

- Neighbourhood integration such as accent colours
- Promote and celebrate Indigenous and public art
- Trees and landscaping coordinated with the City of Vancouver





## **Planning for the future**

- Minimized footprint and visual impact of vent shafts
- future development integration with the station
- Minimized size of emergency exit buildings and positioned to allow easy incorporation with future development
- Station plazas to support efficient passenger movements in all directions

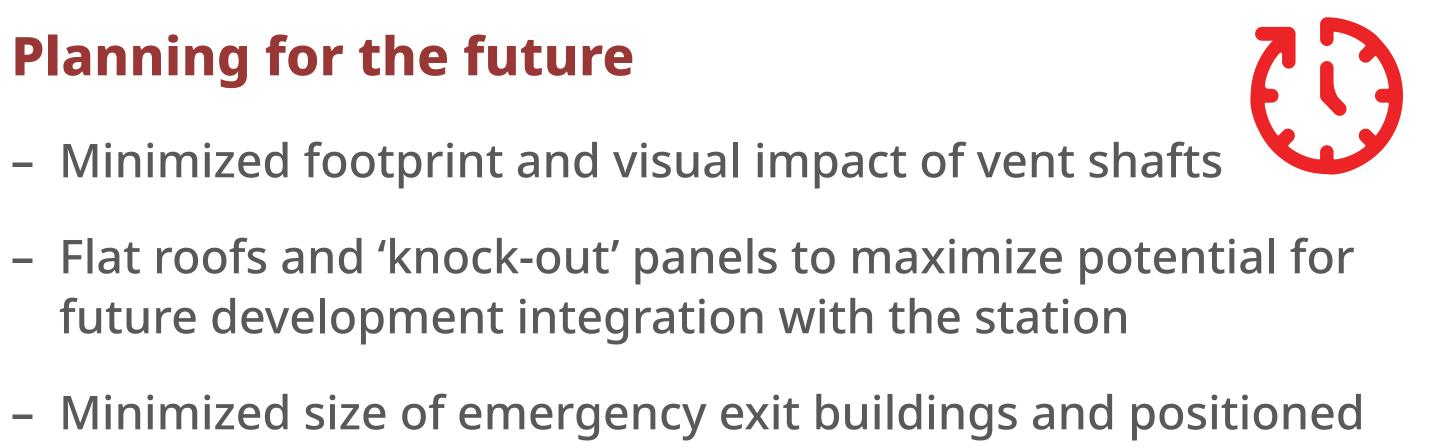
### Design

- Consistent, familiar design and passenger flow across stations
- Enhanced Crime Prevention Through Environmental Design (CPTED) measures
- Incorporating stormwater retention



## **Amenities**

- \_



Single-occupancy washrooms in the Fare Paid Zone accessed with the assistance of a SkyTrain attendant

– Bike parking

Indoor and outdoor seating

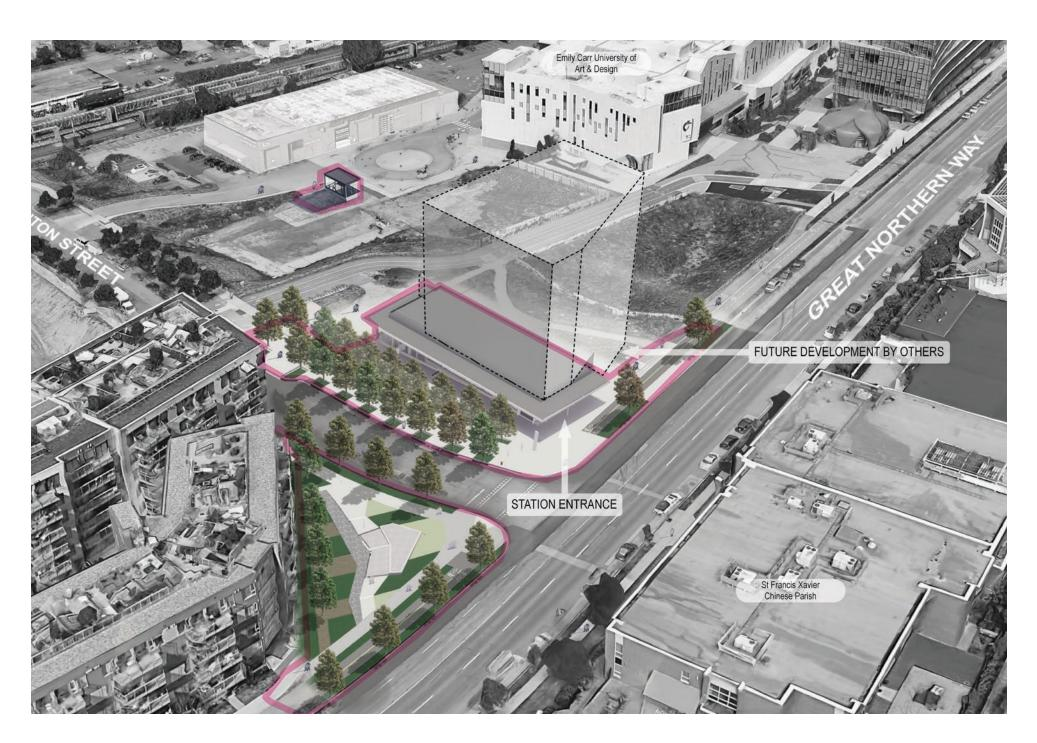


# **Great Northern Way–Emily Carr Station**

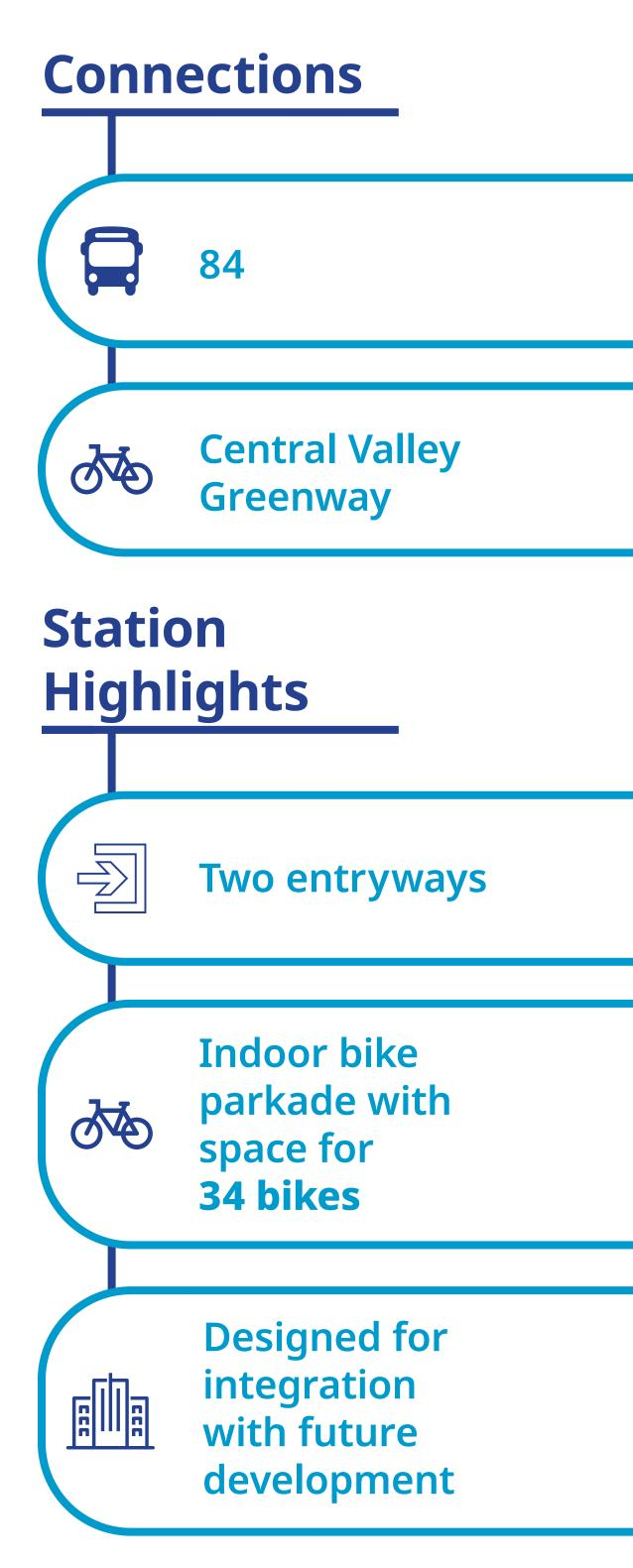
Great Northern Way–Emily Carr Station will be located at the northeast corner of Thornton Street and Great Northern Way, adjacent to the Central Valley Greenway.



Artist's renderings of preliminary conceptual station design. Streetscape design to be finalized by City of Vancouver. Final building design is subject to the City of Vancouver's rezoning process.










# **Mount Pleasant Station**

Mount Pleasant Station will be located at the southwest corner of E. Broadway and Main Street.



Artist's renderings of preliminary conceptual station design. Streetscape design to be finalized by City of Vancouver.





# Connections 3, 8, 9, 19 7th Ave, 10th Ave, Å\$ **Ontario St**

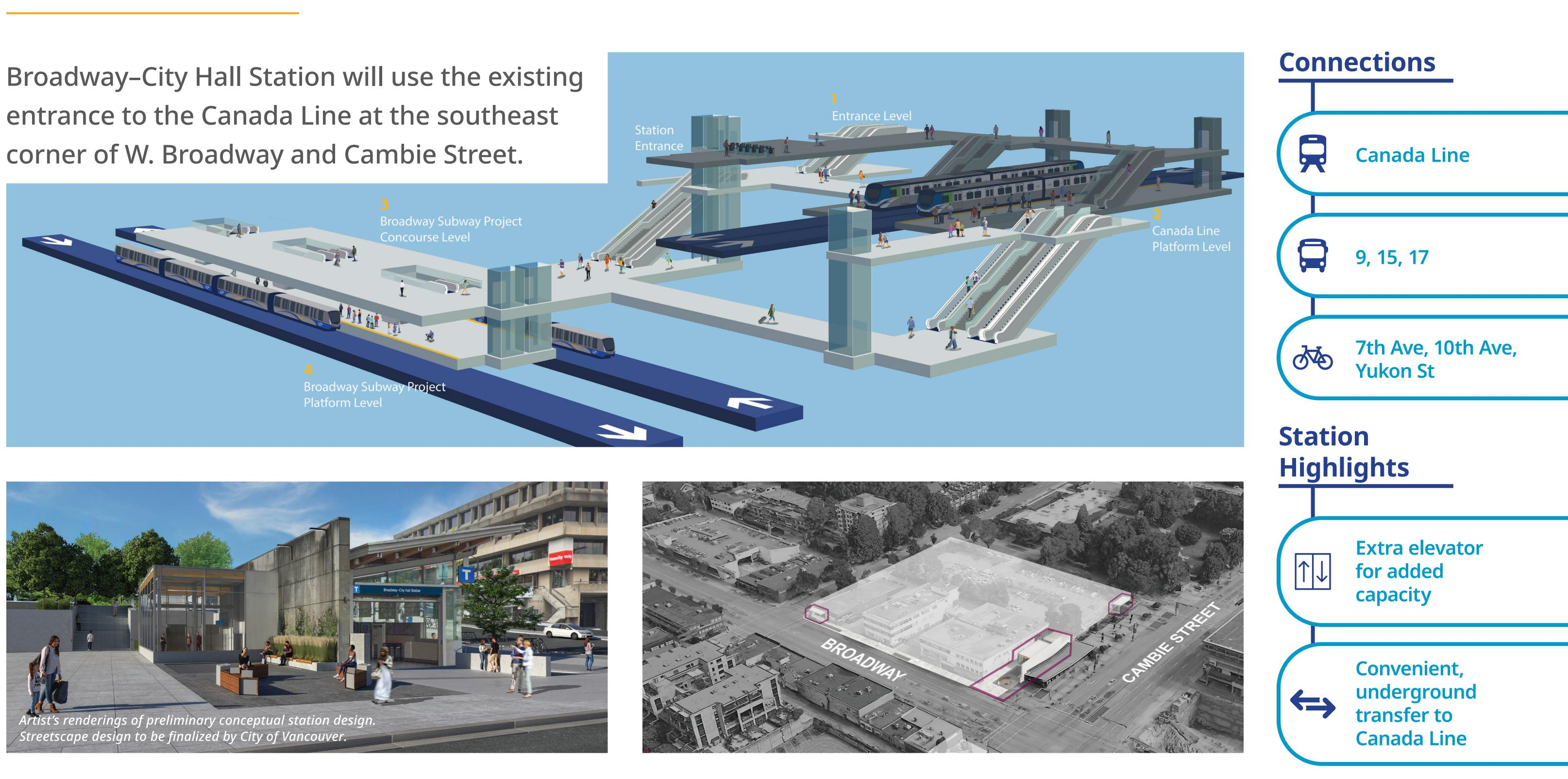
### Station Highlights

Weatherprotected bike racks

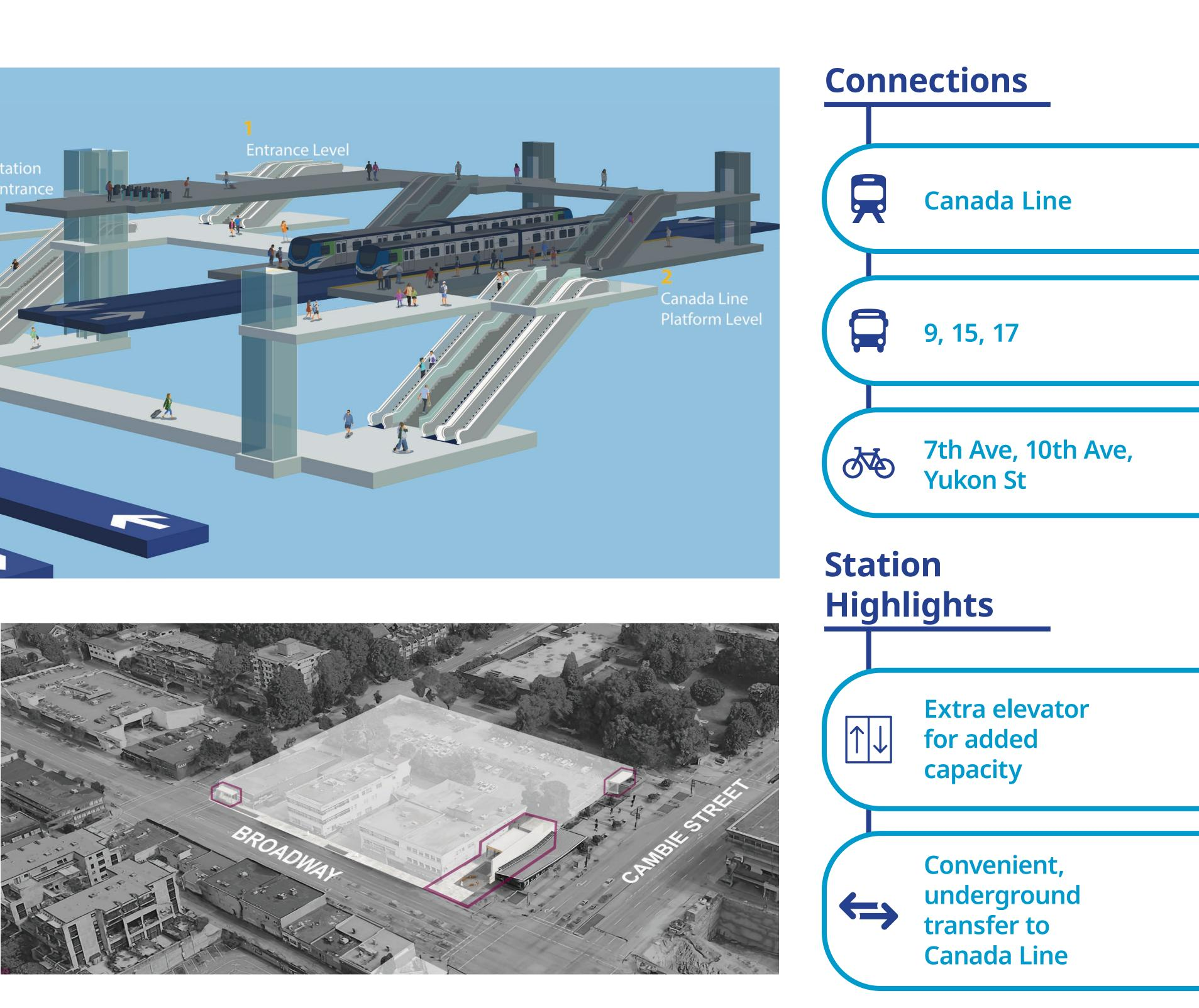
Accent wall in unique station colour



# **Broadway-City Hall Station**










# **Oak-VGH Station**


Oak–VGH Station will be located at the southwest corner of W. Broadway and Laurel Street, near Oak Street.



Artist's renderings of preliminary conceptual station design. Streetscape design to be finalized by City of Vancouver.









# South Granville Station

South Granville Station will be located at the northeast corner of W. Broadway and Granville Street.



Artist's renderings of preliminary conceptual station design. Streetscape design to be finalized by City of Vancouver. Development above station subject to City of Vancouver's approved rezoning and development permit process.





# Connections 9, 10, 16 7th Ave, **A** 10th Ave



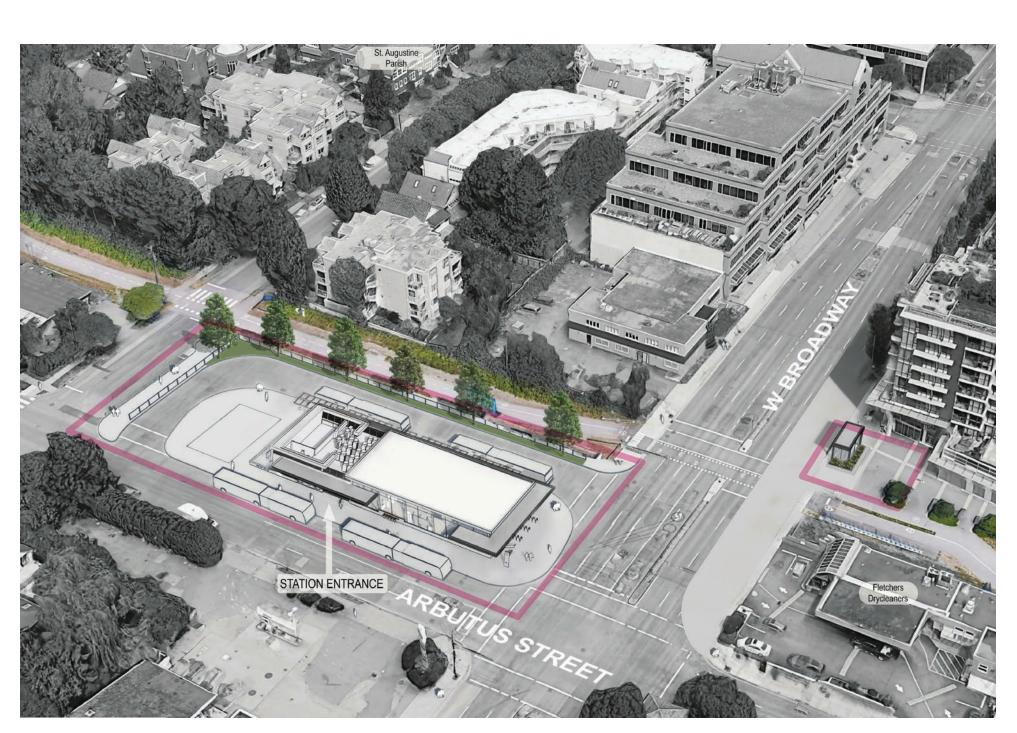


# **Arbutus Station**

Arbutus Station and bus loop will be located at the northeast corner of W. Broadway and Arbutus Street, adjacent to the Arbutus Greenway.



Artist's renderings of preliminary conceptual station design. Streetscape design to be finalized by City of Vancouver.





## Connections

